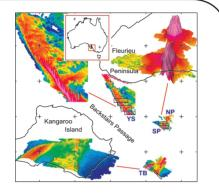
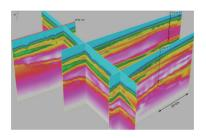
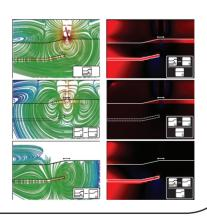
## EXPLORATION GEOPHYSICS

www.publish.csiro.au/journals/eg

10.1071/EGv45n3toc







- 147–153 Prediction and removal of rotation noise in airborne EM systems Terence Kratzer and James Macnae
- 154–163 A description of seismic amplitude techniques James Shadlow
- 164-170 Seismic-while-drilling data processing with seismic interferometry in the Daqing Oilfield experiment Hongtao Liu, Weichuan Huang and Yuguan Li
- 171-176 Optimised edge detection filters in the interpretation of potential field data Lili Li, Danian Huang, Liguo Han and Guoqing Ma
- 177-188 Identifying damaged areas inside a masonry monument using a combined interpretation of resistivity and ground-penetrating radar data Kyosuke Onishi, Tomochika Tokunaga, Yoshihiro Sugimoto, Naoyuki Yamada, Mohamed Metwaly, Katsuro Mogi, Ichita Shimoda and Yoshinori Iwasaki
- 22nd ASEG Geophysical Conference and Exhibition, February 2012
- Airborne electromagnetic detection of shallow seafloor topographic features, 189-200 including resolution of multiple sub-parallel seafloor ridges Julian Vrbancich and Graham Boyd
- 201-207 Efficient forward modelling using the self-consistent impedance method for electromagnetic surface impedance Hugo G. Espinosa and David V. Thiel
- 208-215 Bathymetry, electromagnetic streamlines and the marine controlled source electromagnetic method

Andrew Pethick and Brett Harris

216–222 Pre-stack depth migration for improved imaging under seafloor canyons: 2D case study of Browse Basin, Australia

Helen Debenham and Shane Westlake

223-233 Fault and dyke detectability in high resolution seismic surveys for coal: a view from numerical modelling

Binzhong Zhou and Peter Hatherly

234-241 Prestack time imaging algorithm with simultaneous velocity estimation in hard rock environments

Konstantin Tertyshnikov, Andrej Bóna and Roman Pevzner



